

Cambridge Assessment International Education

Cambridge International Advanced Subsidiary and Advanced Level

GEOGRAPHY 9696/21

Paper 2 Core Human Geography

May/June 2019

INSERT

1 hour 30 minutes


READ THESE INSTRUCTIONS FIRST

This Insert contains all the resources referred to in the questions.


LICs = low income countries.

MICs = middle income countries.

HICs = high income countries.



This document consists of 4 printed pages.



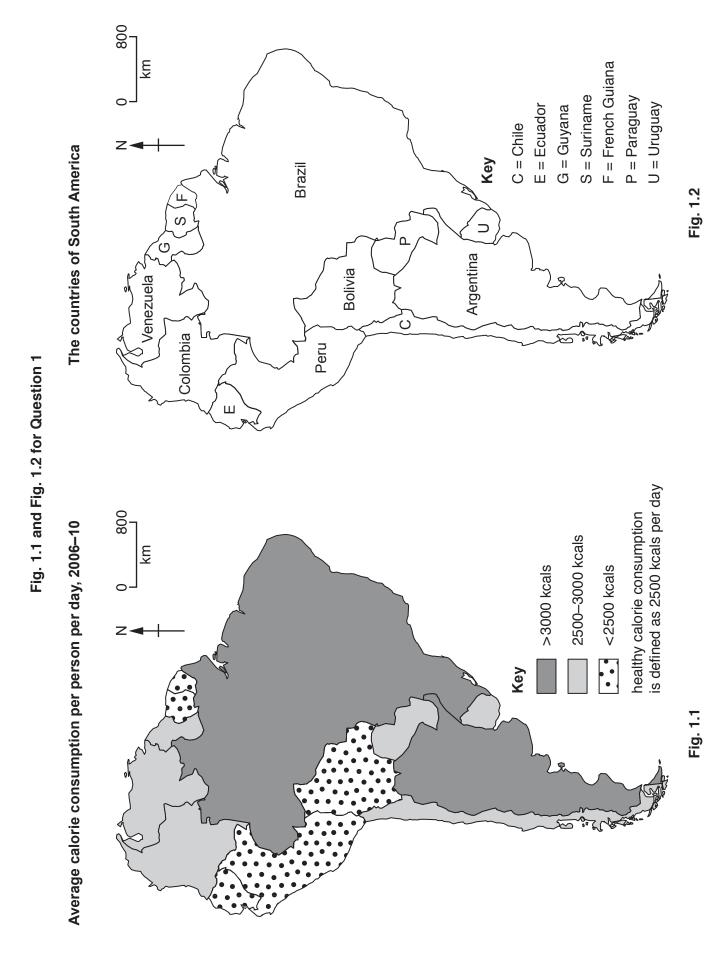


Fig. 2.1 for Question 2

Simplified age/sex structure of a rural area in an HIC in 1975 and 2015

age (years) males females 61 and over Key 46-60 **-** = 2015 - - = 197531-45 16-30 0-15 20 5 5 15 20 15 10 Ò 10 0 percentage

Fig. 3.1 for Question 3

Part of a residential area in Athens, Greece, an HIC in Europe



Permission to reproduce items where third-party owned material protected by copyright is included has been sought and cleared where possible. Every reasonable effort has been made by the publisher (UCLES) to trace copyright holders, but if any items requiring clearance have unwittingly been included, the publisher will be pleased to make amends at the earliest possible opportunity.

To avoid the issue of disclosure of answer-related information to candidates, all copyright acknowledgements are reproduced online in the Cambridge Assessment International Education Copyright Acknowledgements Booklet. This is produced for each series of examinations and is freely available to download at www.cambridgeinternational.org after the live examination series.

Cambridge Assessment International Education is part of the Cambridge Assessment Group. Cambridge Assessment is the brand name of the University of Cambridge Local Examinations Syndicate (UCLES), which itself is a department of the University of Cambridge.

© UCLES 2019